#### **Developing the Svalbard Integrated Arctic Earth Observing System - SIOS** 1

Hanne H. Christiansen<sup>1</sup>, Ilkka Seppo Olavi Matero<sup>2</sup>, Lisa Baddeley<sup>1,g3</sup>, Kim Holmén<sup>4</sup>, Clara Julie Marie 2

Hoppe<sup>5</sup>, Maarten J.J.E. Loonen<sup>6</sup>, Rune Storvold<sup>7</sup>, Vito Vitale<sup>8</sup>, Agata Zaborska<sup>9</sup>, Heikki Lihavainen<sup>2</sup> 3

- <sup>1</sup> Arctic Geophysics Department, The University Centre in Svalbard, UNIS, 9170 Longyearbyen, Norway 4
- $\frac{2}{2}$  Svalbard Integrated Arctic Earth Observing System (SIOS), SIOS Knowledge Centre, 9170 Longvearbyen, Norway
- 5 6 7 <sup>83</sup> Birkeland Centre for Space Science, University of Bergen, Bergen, Norway
- <sup>4</sup> Norwegian Polar Institute, Framsenteret, 9296 Tromsø, Norway
- <sup>5</sup> Alfred Wegener Institute Helmholtzcenter for Polar and Marine Research, 27570 Bremerhaven, Germany 8
- 9 <sup>6</sup> University of Groningen, Arctic Centre, Aweg 30, 9718 CW Groningen, Netherlands
- 10 <sup>7</sup> Norwegian Research Centre, 9019 Tromsø, Norway
- <sup>8</sup> National Research Council. Institute of Polar Sciences, 40129 Bologna, Italy 11
- <sup>9</sup> Institute of Oceanology Polish Academy of Sciences, 81-712 Sopot, Poland 12
- 13 *Correspondence to*: Hanne H. Christiansen (HanneC@unis.no)

14 Abstract. WeBased on the ongoing large climatic and environmental changes and the history of science coordination in 15 Svalbard leading to the development of Svalbard Integrated Arctic Earth Observing System (SIOS), we present an overview 16 of the current gaps in knowledge and infrastructure based on an overalla synthesis of all the recommendations developed 17 aspresented in the main outcome of the annual State of Environmental Science in Svalbard (SESS) reporting of the Svalbard 18 Integrated Arctic Earth Observing System (SIOS), SIOS. Recommendations from the first four years of SESS reporting 19 represent the point of view of the wide scientific community operating the large observing system implemented in Svalbard 20 (SIOS) since 2018, and aim to identify the scientific potential to further develop the observing system. The recommendations 21 are bottom-up inputs for a continuous process that aims to accomplish the vision and mission of SIOS: optimising, integrating 22 and further developing the observing system in an Earth System Science (ESS) perspective. The primary outcome of the 23 synthesis work is the evidence that ESS in SIOS has, during the first 4 years of operation, naturally developed from individual 24 scientists or smaller groups of scientists to larger disciplinary international groups of scientists working together within the 25 different environments (atmosphere, cryosphere, marine and terrestrial environments). It is clear that strategic efforts towards 26 interdisciplinarity are necessary for operating fully at ESS scale in Svalbard. As Svalbard is experiencing the largest ongoing 27 warming in the Arctic and worldwide, SIOS is in a unique position to perform a full-scale study of all processes impacting 28 ESS dynamics and controlling the water cycle, using all parts of the SIOS observation network, with a large potential for 29 increasing the understanding of key mechanisms in the Earth System. We also identify the potential to upscale Syalbard-based 30 observations collected in SIOS to pan-Arctic scale, and to global scale, contributing to full scale ESS.

31

1.

# Introduction to ongoing climatic and environmental changes in Svalbard

32 The Arctic Earth System is experiencing rapid transformations driven by climate change. The archipelago of Svalbard (74°-33 81°N), located halfway between Norway and the North Pole, is experiencing some of the largest climatic changes during the 34 last decades, making it an Arctic hotspot. Svalbard has the longest high Arctic meteorological record from the Longyearbyen 35 area extending back to 1898. It clearly shows how surface warming has been ongoing during the last half century (Fig 1). 36 Isaksen et al. (2022) identify a statistically significant and exceptional to the Arctic and globally record-high annual surface 37 air temperature warming of up to  $2.7^{\circ}$ C per decade, with a maximum in autumn of up to  $4.0^{\circ}$ C per decade for north easternmost 38 Svalbard, on the Karl XII-øya islands (1991-2020). In central Svalbard the surface air temperature at Longvearbyen airport 39 has had a linear increase of 3.8°C in the 1899–2018 period. This is about 3.5 times more than for the global mean temperature 40 during the same period (Nordli et al. 2020). Also, the annual warming rates have accelerated since the 1980s up to the latestlast 41 decade since 1981 (Isaksen et al., 2022). This warming is closely linked to substantial reduction in sea ice and an increase in 42 sea surface temperatures in the Northern Barents Sea. For this region, summers (JJA) have had the lowest decadal surface air 43 temperature warming ranging from 0 to 0.7°C, but with Karl XXII-øya experiencing a decadal warming rate of 1.3°C, while 44 winters (DJF) have seen up to 3.8°C per decade, and springs (MAM) 2.1°C per decade, all numbers based on the 2001-2020 45 period (Isaksen et al., 2022). The sea surface temperature has increased by 0.8°C per decade for the last two decades along 46 western and southern Svalbard, and in the southeastern Barents Sea, representing some of the largest sea surface warming rates 47 observed in the Northern Hemisphere, and reflecting the larger and warmer inflow of Atlantic Water by the West Spitsbergen 48 Current to this region (Isaksen et al., 2022). This inflow may also influence the late freeze-up of the Northern Barents Sea and 49 Franz Josef Land areas. Clearly, the ongoing environmental changes show how different parts of the Earth System are affected 50 and interacting in their responses to the ongoing surface warming both on land and in the sea.

51 In the mesosphere from 76-90 km, the hydroxyl (OH\*) airglow temperature series from Longyearbyen is one of the longest 52 continuous measurement records of winter temperatures in the world extending from 1983 to the present (Wurst et al., 2023). 53 The overall daily average mesospheric temperature for the 2005 – 2012 seasons was -67.15°C, 3°C colder than studies from 54 earlier time periods (Holmen et al. 2014). Temperatures at 90 km altitude above Svalbard have also been determined using a 55 meteor wind radar and subsequently calibrated by satellite measurements for the period autumn 2002 to 2019. The cooling rate during summer months is  $9.9 \pm 2.9^{\circ}$ C decade<sup>-1</sup> between 2002 and 2012, and  $4.3 \pm 1.2^{\circ}$ C decade<sup>-1</sup> between 2002 and 2019 56 57 (Hall et al. 2020). Carbon dioxide is a major driver of long-term trends in the upper atmosphere. This, along with other 58 greenhouse gas emissions, causes a general cooling effect of about -1 to -3 °C/yr at 250 km altitude (Zhang et al. 2016). Radar 59 observations have also shown that the situation is different between the low and high latitude regions, with the high latitudes 60 showing less cooling, even some warming above 300 km altitude (Lastovicka 2017). Similarities between the observations of 61 atmospheric vertical temperature trends and climate model projections are pointed out by the IPCC (IPCC, 2021), which state 62 that new techniques permit more robust quantification of temperature values and trends, allowing an improved confidence in 63 the vertical structure of temperature changes.

64 The Svalbard region is furthermore experiencing Atlantification of the surrounding seas, as increased ocean heat is transported 65 to the region from the west in the form of Atlantic water masses (Efstathiou et al., 2022). Concurrent changes in oceanographic conditions (e.g., water temperature, nutrient loading, stratification), together with transport of organisms from further south, 66 67 may significantly alter species composition and productivity of Svalbard's coastal marine ecosystems (Bischof et al. 2019, 68 Assmy et al. 2023). Arctic terrestrial flora and fauna are generally sensitive to warming, but trends over a period of time are 69 heterogeneous and complex (Bjorkman et al., 2020; O'Connell et al. 2006, Pedersen et al. 2022). Most terrestrial Arctic 70 endemic species in Syalbard are experiencing negative consequences induced by the warming environment (Descamps, 2017). 71 In the terrestrial ecosystem, increased winter air temperatures are often accompanied by increases in the frequency of 'rain-72 on-snow' events, one of the most important facets of climate change with respect to impacts on flora, fauna and society (Hansen 73 et al., 2014). Also, given that all the cryosphere components are inherently sensitive to temperature change especially around 74  $0^{\circ}$ C, Svalbard has experienced a continued net loss of ice (Meredith et al., 2019). The latter is a natural integrator of climate 75 variability and provides some of the most visible signatures of climate change, with retreating glaciers, shorter snow-covered 76 seasons and thawing permafrost (Constable et al., 2022).

#### 77

#### 1.12 Science coordination in Svalbard leading to Svalbard Integrated Arctic Earth Observing System – SIOS

78 The potential to develop Syalbard as a full ESS regional distributed Research Infrastructure (RI) to study Arctic environmental 79 change was identified already in 2007. To reach this goal, cooperation between the numerous national research stations, 80 institutes, initiatives, and data collections in Svalbard had to be greatly improved. To achieve this, the concept of Svalbard 81 Integrated Arctic Earth Observing System (SIOS) Research in Svalbard has a long tradition, going back at least to the "La 82 Recherche" expeditions in 1838 and 1839. Early work was in expedition form, but some permanent observatories emerged 83 from the International Geophysical Year (IGY) in 1957 (Norges Forskningsråd, 1997). A French station ("Corbel") was 84 established outside Ny-Ålesund, as well as the Polish station in Hornsund. The first more permanent research establishment 85 came in 1967 when the Kongsfjord Telemetry Station was set up in Ny-Ålesund for communication with the European Space Research Organization satellites. This was in close collaboration with The Norwegian Polar Institute, which established a 86 87 research station in Ny-Ålesund in 1968. The telemetry station was discontinued in 1974. A diversification of research in Ny-88 Ålesund began with the Norwegian Institute for Air Research and University of Tromsø conducting activities as of the middle 89 of the 1970-ies. Norwegian universities and other institutions began sending summer expeditions to Ny-Ålesund, followed by 90 expansion of activities after the 1990s with institutions from numerous nations establishing a presence. It soon became apparent 91 that many projects worked on similar topics, and were partially duplicating logistical and scientific efforts. This was one of 92 the motivations for establishing the Ny-Ålesund Science Managers Committee (NySMAC) in 1994 as an organisation to 93 coordinate research and logistics. As NySMAC matured there was an increased desire to coordinate also the scientific questions 94 addressed. This led to the formulation of the NySMAC flagship programs, which were essentially established around the four 95 themes that *de facto* were most studied in Ny-Ålesund (Atmospheric science, Glaciology, Marine Science and Terrestrial

96 <u>Science</u>).

- 97 The research landscape in Svalbard then further developed. In Barentsburg there have been scientific activities under the 98 auspices of the Russian Arctic Antarctic Research Institute for decades. In Longyearbyen there were several research projects 99 present from around the time of the opening of the airport in 1975. The University Centre in Svalbard (UNIS) was established 100 in Longyearbyen in 1993, and has since grown to its present scale of ~50 scientific personnel and an annual throughflow of 101 about 750 students (200 student year equivalents per year). In addition to research activities in these permanent sites, a large 102 number of studies and projects have been carried out in the surrounding parts of the archipelago, with the scope to study the
- 103 glaciers, permafrost, vegetation and ecosystems in a changing climate.
- 104 With the diversity of research spreading across Svalbard, a need for better sharing of information about ongoing research was 105 seen and Syalbard Science Forum (SSF) was established in May 1998 under the auspices of the Norwegian Research Council 106 (St.meld.nr.22, 2009). SSF has expanded its activities with a new mandate in 2005 and rapidly evolved to its present 107 organisation with a permanent office in the Svalbard Science Centre in Longyearbyen. The initial task of SSF was to establish 108 the Research in Svalbard (RiS) database which then was a paper-based annual report. Today RiS is a fully digital direct 109 information platform with past, ongoing, and planned research projects in Svalbard. Everyone doing research in Svalbard is 110 expected to contribute to the RiS database. SSF has two meetings per year for Syalbard-wide research, providing information 111 exchange between the major research nodes in Svalbard (Barentsburg not participating since February 2022). SSF does not 112 make scientific priorities or recommendations per se, but facilitates the flow of information. SSF also provides some funding 113 opportunities to further scientific cooperation in Syalbard and enable the recruitment of young scientists to Arctic research, as 114 well as organising a conference focusing on Svalbard Science every other year.
- 115 The next challenge for the scientific community was to dare formulate and tackle larger Syalbard-wide endeavours where 116 questions larger than any single of the research entities would be able to pursue on their own, e.g. an Earth System Science 117 perspective. Another challenge was harmonising data and making it openly available using machine readable formats, so that 118 results from different contributors can be utilised together with minimal data revision. These were visions and roles that none 119 of the existing structures were designed to undertake. The creation of Svalbard Integrated Arctic Earth Observing System (SIOS), an Earth System Science (ESS) -guided independent international consortium was therefore a next step (St.meld.nr.22, 120 121 2009) to bring together the full scientific benefits of the previously established practical research cooperation bodies. Towards 122 this backdrop the potential to develop a full ESS regional distributed Research Infrastructure (RI) to study Arctic environmental 123 change in Svalbard was identified already in 2007. To achieve this, the concept of SIOS was developed through an EU funded 124 preparatory phase project 2010-2013, and the operation continued with an interim phase 2014-2017. Thanks to great efforts 125 during the previous 10 years. SIOS entered its operational phase in 2018.
- The mission of SIOS is to study the environment and climate in and around Svalbard to develop an efficient observing system, share technology, experience and data, close knowledge gaps and decrease the environmental footprint of science. The aim of SIOS is to perform an integrated assessment of how Arctic Earth System changes are developing and interacting with a clear

aim to connect the different scientific subdisciplines for improved ESS understanding. SIOS presents opportunities for research and the acquisition of key knowledge on global environmental change, with a focus on processes and their interactions between different <u>spheresenvironments</u>, i.e., biosphere, geosphere, atmosphere, cryosphere, and hydrosphere. The vision of SIOS is to be the leading long-term observing system in the Arctic to serve Earth System Science <u>andfor</u> society: <u>(https://sios-</u> svalbard.org).

134 SIOS is currently a consortium of 2928 international research institutions from 10 different countries (https://sios-svalbard.org) 135 that own or operate research facilities in the Svalbard region, or that provide research data relevant for the consortium. Together 136 the consortium develops and maintains a regional observational system (Fig.2) for long-term measurements in and around 137 Svalbard, addressing Earth System Science questions related to Global Change. The members own and give access to their 138 research infrastructure. Data produced by SIOS members follow The SIOS data policy states that new data contributions 139 from the consortium are to be made available through the SIOS data management system (SDMS, https://sios-140 syalbard.org/Data), and that they need to follow the FAIR (Findable, Accessible, Interoperable, Reusable) guiding principles 141 for scientific data management and stewardship (Wilkinson et al. 2016), and they are accessible through SIOS data management 142 system, 2016). SDMS includes a federated database system, in which the individual datasets are hosted at contributing data 143 centres across the globe and metadata records about these data are stored in a SIOS metadata catalogue. The datasets can be 144 accessed through a portal hosted on the SIOS website (https://sios-svalbard.org/metsis/search). At the time of writing the 145 database provides access to over 550000 datasets, with the longest time series spanning over 70 years back to 1945. The 146 currently available datasets follow the FAIR guiding principles to a varying degree, and a large fraction of them are from the 147 Norwegian National Ground Segment for satellite data (https://www.satellittdata.no/en/metsis/search). SIOS also hosts a 148 separate portal (https://www.sios-svalbard.org/sios-ri-catalogue), in which the current, historic and planned observation 149 facilities collecting SIOS data are documented.

The operations of the SIOS consortium are coordinated by the SIOS Knowledge Centre (SIOS KC), the central hub of SIOS.
SIOS has five active working groups with different tasks: Science Optimisation Advisory Group, Research Infrastructure
Coordination Committee, SIOS-Data Management System working group, Remote Sensing Working Group and Information
Advisory Group. The mandate of the Science Optimisation Advisory Group (SOAG) is to prioritise ideas and initiatives for
the-observing system development, considering scientific and societal relevance, feasibility and realism.

The previously-mentioned flagship programs of Ny-Ålesund are developing and taking an increasing role in formulating upcoming research projects and programs which have direct similarities with the priority processes in SIOS. An intimate relationship between SIOS and the NySMAC flagship programs is a logical and emerging development. SIOS and SSF have some overlapping activities in supporting projects, but whereas SSF does not prioritise science, SIOS seeks to actively coax member institutions towards embracing new and bigger scientific endeavours.

## 160 <u>2.</u>1.2 State of Environmental Science in Svalbard

As SIOS entered operation in 2018, an important overview tool for the observing system was initiated, the annual report series: State of Environmental Science in Svalbard (SESS). The overall aim of the reports is to summarise the state of current knowledge of key ESS parameters and analyse how these interact. The SESS reports contain peer-reviewed scientific chapters and associated outreach summaries. During the first 4 years of operation (2018-2021), a total of 40 individual chapters presented 169 recommendations (Orr et al., 2019; Van den Heuvel et al., 2020; Moreno-Ibáñez et al, 2021 & Feldner et al, 2022). Most SESS contributions have been reviews, but data summaries and updates to earlier SESS contributions have also been included. The SESS contributions have been authored by international and sometimes multidisciplinary groups.

168 The SESS recommendations are a bottom up process to develop the SIOS RL as topics are proposed by international research 169 groups and selected through a review process. Proposals have been concerning new topics or simply updates to carlier SESS reporting. SESS reports are the integral part of the SIOS work program aimed to develop a coherent Svalbard observing system 170 171 for many uses and users (Fig. 3). SIOS, i.e. the SIOS member institutions, the SIOS working groups, and the SIOS Knowledge 172 Centre are the internal forces that try to move the Svalbard scientific community forward to provide better Earth system science 173 data in Svalbard and thus, serve societal needs related to climate change, pollution and biodiversity loss. The different aspects 174 of the Earth System and the means to improve the observing system are the preoccupation of the many SIOS working units, 175 including task forces that are formed from different SIOS working groups, individuals from SIOS member institutions working 176 in secondments on a specific topic within SIOS, and expert residents such as the SIOS Chair targeting to utilise SIOS data in 177 scientific research. With the principles of cooperation, innovation and data harmonisation this work ensures that the SIOS 178 community produces relevant long-term data series, the SIOS core data (https://sios-svalbard.org/CoreData), and improved 179 research infrastructure (https://www.sios-svalbard.org/sios-ri-catalogue) as basis for new research projects and capacity 180 building. The SESS report allows research groups from member institutions to identify observational gaps and provide 181 recommendations on how to close those in a bottom-up process. The SESS reports are released annually in the last week of 182 January, during an annual SIOS conference called the Polar Night Week. This event is also the main venue for stakeholders, 183 researchers, and SIOS working groups to meet for discussing and finalising consortium activity plans for the following years. 184 The plans are then further aligned with strategic aspects by the General Assembly of SIOS in a top-down process, allowing 185 the work program to develop with input from all levels of SIOS.

# The SESS reports help develop the SIOS research infrastructure, as topics are proposed by international research groups and selected through a review process. The calls for input to the SESS reports have been open to all interested researchers from the SIOS member institutions and from other institutions with research activity in Svalbard. Each SESS contribution has been urged to connect interdisciplinarily with the different ESS spheres to allow for improved ESS understanding. SESS recommendations within the reports form an integral part of the contributions and help identify the scientific knowledge gaps, recommend improvements in terms of research infrastructure<u>RI</u> and rising societal needs in Svalbard. The topics of SESS

192 chapters have ranged across the many sub-disciplines of ESS from atmosphere, cryosphere to the marine and terrestrial

environments. The objective of this paper is to 1) present the synthesis of the SESS recommendations and 2) discuss how to
further develop SIOS to serve the pan-Arctic ESS community.

# 195 <u>2.2 The State of interdisciplinary Earth System Science in Svalbard</u>

196 Understanding the value and accessing the work performed in SIOS and published in the SESS reports, the state of the 197 interdisciplinary scientific background is obviously essential. There are numerous publications on the state of science within 198 the separate ESS disciplines in Svalbard. Only a few of these address interdisciplinary research questions cutting across 199 disciplines. However, at few exist such as Peeters et al. (2019), who identified a climate-cryosphere regime shift stressing the 200 linkages between the ongoing meteorological changes towards more winter rain precipitation and thicker ground ice covers 201 affecting the cryosphere, but also affecting the biological environment with animal foraging being moved to ice-free grounds. 202 This changing form of precipitation is thus identified as important for changes in the high-arctic terrestrial environment (Peeters 203 et al., 2019). It has also been identified at Arctic scale (Bintania & Selten (2014) that increased winter precipitation is primarily 204 due to intensified local evaporation typically from open sea, thus clearly linking the ongoing increases in Arctic winter 205 precipitation to the marine environment as well. The most recent review of snow research in Svalbard (Zdanowicz et al., 2023). 206 largely based on SIOS work and collaboration, identifies knowledge gaps and research needs in snow science. In doing so the 207 review relates these gaps and needs to other cryospheric fields such as glacier mass balance and active layer thickness above 208 permafrost, but also to atmospheric conditions in relation to snowpack pollution and to terrestrial ecology and hydrology. 209 Clearly some scientific fields do recognise their interdisciplinary scientific connections. With respect to extreme precipitation 210 events over Svalbard, it is well-known that these are caused by moisture transport extending thousands of kilometres south 211 into the subtropical Atlantic and often characterised as 'atmospheric rivers' (Serreze et al, 2015; Müller et al., 2022). The 212 increase in extreme precipitation events over the last four decades in Svalbard have been directly linked to the sea ice extent 213 east of Greenland, as this sea ice shields the west coast of Syalbard from incoming southerly moist air (Müller et al., 2022). 214 Thus results show clear linking of meteorological changes with changes in the marine environment and with well-known 215 consequences for ecosystems, cryosphere and society at Arctic scale.

# 216 2.<u>1. 3.</u>Methods

SOAG performed the first synthesis of the output of the SESS reporting to identify how to improve and develop SIOS. A task force was established from SOAG and SIOS-\_KC which included experts from all ESS environments. This approach was considered most natural and sustainable when reviewing and condensing the recommendations, focusing on the atmosphere, the cryosphere and the marine and terrestrial environments. The main aim of the synthesis was to identify, condense and prioritise the recommendations into key recommendations for the four environments and use these to identify joint interdisciplinary or overall recommendations that expand across the entire Svalbard Earth System. An open process took place with as much participation from all SESS authors as possible, inviting lead authors from all SESS chapters within the four environments to thematic workshops, with the focus on condensing the range of recommendations within each of their environments. The task force has worked fully online, and due to COVID-19, the four thematic environment workshops had, unfortunately, to be held online in early winter 2022. The cryosphere workshop brought together 6 SESS authors covering widely different parts of the cryosphere SESS contributions. For the atmosphere, 5 authors and experts largely discussed the list of recommendations extracted for this domain.

In each environment workshop, the recommendations were grouped and condensed to obtain an overview of the main recommendations within each environment. Based on this thematic condensation of the key recommendations from the four environments, the task force then discussed and further condensed the recommendations across for the entire ESS focusing on interdisciplinarity. Finally, the entire SOAG provided feedback and the Board of Directors of SIOS approved the report as a guiding document for developing SIOS RI.

235 **3.2. 4.** Results

223

### 236 **34.1 Key recommendations from the atmosphere, cryosphere, marine and terrestrial environments**

237 Here we briefly present the main recommendations from the four different environments of the SIOS ESS.

# 238 **<u>34</u>.1.1 Atmosphere**

239 —In the mesosphere / lower thermosphere -ionosphere (M/LTI) system (40 - 400 km), research focuses on understanding the 240 interaction and coupling between the neutral and ionised atmospheric components, energetic particle fluxes, ionospheric 241 instabilities, and the cusp auroral region. In the troposphere, stratosphere (T/S) system (0 - 40 km) research focuses on such 242 topics as aerosol-cloud interactions, atmospheric chemistry in the Arctic boundary layer, stratospheric ozone and surface 243 spectral UV fluxes. Several recommendations focus particularly on identifying methodological, technological or observational 244 gaps along with the need to continue existing long time series measurements. (Table 1). For the M/LTI region this is centred 245 around maintaining well established, larger facilities, such as radars, which can provide multiple parameters such as 246 temperatures, densities, atmospheric motion, energy dissipation rates, across multiple scales, with an established, extensive 247 international use base. The facilities have built up extensive long-term databases and provide the opportunity for additional 248 instrumentation to be deployed in their vicinity.

Suggested improvements for the lower atmosphere include filling gaps in observations of spectral UV, black carbon, local sources of biological aerosol precursors as well as further meteorological and hydrological measurements. Recent developments in unmanned aerial vehicles (UAV) and miniaturisation of electronics and instruments should be exploited to develop more mobile observational platforms. There should also be a push to increase the number of parameters observed by AWS (Automatic Weather Station), especially in Eastern and Northern Svalbard. There should also be a stronger connection and integration with measurements performed in East Greenland.

# 255 **<u>34</u>.1.2 Cryosphere**

256 The cryosphere synthesis is based on contributions within hydrology, glaciology, seismology, permafrost, snow, and on UVA 257 of the cryosphere. SIOS has fostered international groups collaborating in Svalbard within the different cryospheric 258 subdisciplines. The group on snow research has been leading the way with collaborating extensively and is now running a 259 SIOS pilot snow project. The group has also submitted a joint manuscript for peer-review based on this collaboration. The four 260 main recommendations from the cryosphere group are listed in Table 1. The changing water cycle during climate change was 261 identified as an overall scientific knowledge gap that needs all parts of the cryosphere to be involved, and in addition needs 262 extended links to the atmosphere. Integration across SIOS was found to be increased by establishing supersites building on 263 existing SIOS observations. Longvearbyen-Adventdalen area was identified as an obvious candidate where repetitive central 264 observations in combination with remote sensing can serve society and students and even with possibilities for citizen science 265 to be developed. There is also a wish for methodological coordination across the cryospheric research fields with, for instance, 266 time-lapse cameras, remote sensing (InSAR), fibre-optic cables for high spatial observations, ground penetrating radar, 267 seismics/cryoseismicspassive/active seismic and cryoseismic measurements, and potentially networks of these types of 268 measurements across different SIOS supersites. Supersites are also instrumental for developing and harmonising methods to 269 ensure that all collected data are comparable and immediately usable.

Finally, it would be optimal to equip SIOS for observing sudden cryospheric events affecting the cryosphere such as glacial lake drainage (GLOFs) or meteorological extreme events such as autumn or winter rainstorms causing landslides and increased runoff due to extensive snow melting. These topics are also important for interdisciplinary studies.

#### 273 **<u>34</u>.1.3 Marine**

274 The marine synthesis is based on contributions covering the following topics: oceanic circulation, ocean-atmosphere 275 interactions, plankton monitoring, sea ice thickness, microplastic pollution and the status of Svalbard coastal waters. Major 276 recommendations identified a need for a marine observing infrastructure development that provides data needed to fill critical 277 gaps in the observing system. Specifically, these included autonomous observational sites for co-located long-term monitoring 278 of ocean physics, biogeochemistry and ecology (with the latter two currently being under sampled with continuous methods), 279 enhanced sampling capabilities during the winter and early spring season, as well as spatially increased data collection by a 280 wider involvement of ships of opportunity. This recommendation could be addressed by specific funding via SIOS access and 281 optimisation calls that provide access to existing infrastructure and aid the development of new infrastructure. Homogeneous 282 data collection in disparate areas and by various teams could be ensured by a -dedicated programme for harmonisation of 283 marine measurements around Svalbard. To fulfil this need, marine infrastructure network workshops have been organised by SIOS, encouraging further cooperation on joint scientific programs. This network would be well suited to develop a handbook of best practices for ocean observing approaches and data management. The four most essential recommendations for marine ESS Observing System development were identified: (i) to extend the geographical and temporal coverage of research activities, (ii) to enhance year-round observations to resolve seasonal variability in the ocean, (iii) to support research activities exploring linkages between fjord, shelf and open ocean systems, and (iv) to establish long-term year-round monitoring of marine biota.

# 290 **<u>34</u>.1.4 Terrestrial**

291 Several recommendations relate to infrastructure, wider data collection and remote sensing. Measurements on varied spatial 292 scales and development of models are mentioned frequently, but still need further implementation. Notably, there is no 293 contribution on lake systems and just one recommendation for experimental design. Overall, there is a need for co-location of 294 measurements to integrate various disciplines, temporal and spatial scales, experimental manipulations and to facilitate model-295 based quantitative analysis. Current examples include the terrestrial flagship in Ny-Ålesund (Pedersen et al. 2022), the COAT 296 program offed by the Norwegian Polar Institute (Ims et al., 2013), and the Bjørndalen Integrated Gradients (BIG) studies 297 initiated by the University Centre in Svalbard. COAT is a national ecosystem-based monitoring system of low and high Arctic 298 terrestrial environments, developed as a joint effort by the Fram centre institutions already in 2013 before SIOS was initiated. 299 COAT is now fully integrated into SIOS, and the two projects have received joint Norwegian infrastructure funding. These 300 studies should further develop, with new methods and technologies facilitating more spatially and temporally extensive and 301 high-resolution automated measurements of biological parameters. There needs to be a focus on long-term ecosystem-based 302 monitoring to establish how various anthropogenic pressures affect the Arctic environment. Climate change is likely to 303 transform Arctic terrestrial ecosystems beyond scientists' current abilities to make predictions. Therefore it is important to 304 have scientifically robust ecosystem-based, integrated systems to detect the fast changes from climate change, which is the 305 overall overriding threat, on terrestrial ecosystems.

## 306 **34.2 Knowledge gaps and associated improvement potential in Svalbard Earth System Science**

In addition to these environment-specific recommendations, interdisciplinary and overall recommendations that all four SESS environments have brought up have been identified, and further synthesised for increasing and improving the interdisciplinarity of SIOS.

With Svalbard experiencing the largest ongoing warming in the Arctic and worldwide and with the closely associated further environmental changes, this puts SIOS in a unique position to provide coordinated datasets to investigate ongoing processes in the Earth-system in a coupled manner. SIOS can quantify and understand in detail all physical processes that ultimately warm the atmosphere, turning ice into water with all the resulting consequences this has on the entire Earth System. This warming is controlled by the atmosphere and changes in ocean currents and impacts the cryosphere, as well as the terrestrial and marine environments. By using the entire observation network of SIOS to perform a full-scale study of all the processes which impact Earth System dynamics controlling the water cycle, a major potential for increasing the understanding of key mechanisms in the Earth System has been identified. Such a study has potential to provide large knowledge gain, and thus further the understanding of effects on the Svalbard Earth System.

319 Many cross-cutting individual SESS recommendations indicate the relevance and need of atmospheric parameters and 320 observations for studying the other environments in SIOS. Also, cross-cutting actions between the atmosphere, hydrosphere 321 and cryosphere have been indicated as areas of clear interest. Influences on the upper atmosphere from within the Sun-Earth 322 system, unique to the polar regions, have been shown to effect ozone depletion down to stratospheric altitudes (30km) and that 323 this may become more prominent with climate change (Maliniemi et al. 2020). In turn, lower atmospheric processes, such as 324 waves and tides, can influence the dynamics and behaviours of the upper atmosphere (Stober et al. 2021). The degree of 325 influence is a topic of debate, with global models failing to reproduce some of the observed effects (e.g., Oliver et al. 2013, 326 Chossen 2020). Precipitation and wind action in the lower atmosphere result in long- and short-range transport of dust and 327 aerosols and accumulation of black carbon on snow and glaciers. Arctic terrestrial ecosystems, such as vegetation and its 328 components, and microbial communities, are impacted by air temperature, wind and precipitation, all of which are directly 329 controlled by -the atmosphere. For instance, spectral characteristics of downwelling flux influence vegetation and microbial 330 community. Melting of snow and glaciers, coupled with thawing of permafrost (and an increase in active layer depth), supply 331 water, sediment, microbes and aqueous chemical species through the terrestrial environment into the marine environment, via 332 the hydrological system. The pathway from cryosphere though terrestrial to marine thus links all spheres in SIOS. Thus, all 333 these identified cross-cutting topics clearly hashave large potential if coordinated to fill the identified knowledge gap of the 334 water cycle and its consequences.

With the bottom-up approach of the SESS contributions, the development of a perspective from within the four environments was clearly a very natural starting point for synthesising. To start increasing the interdisciplinarity and cross-cutting nature of SIOS, a next step is to increase the dialogue between the different environments. Potentially, dedicated workshops on specific topics such as radiative forcing between two or more SIOS environments could be a starting point. Such workshops should also be tasked with pointing out optimal observations needed for datasets to fill and address the overall identified cross-cutting knowledge gap.

Additionally, all environments of SIOS depend on obtaining better spatial and temporal coverage of observations in and around Svalbard. This can be achieved through increased and coordinated instrument deployments that better cover the physiographically different regions of Svalbard including various landscape/seascape/icescape types and boundaries between them (e.g., the coastal zone). As warming is greatest in the eastern part of the Svalbard area (Isaksen et al., 2022), it is the ambition to expand the SIOS observation system to also cover the eastern and northern part of Svalbard. Given the high ambition for preserving these relatively untouched parts of the archipelago of Svalbard, such expansion might have to be mainly based on remote sensing observations and/or dedicated supersites based mainly on the use of new low-maintenance 348 technology. For example, the findings regarding Arctic vegetation and its climatic control by Bjorkman et al. (2020) highlight 349 the need for more geographically widespread, integrated, and comprehensive monitoring efforts that can better resolve the 350 interacting effects of warming and other local and regional ecological factors. In this case, studies across the entire vegetation 351 zonation of Svalbard are important to fully understand the effects of climatic changes to the entire flora of the different Arctic 352 vegetation zones. The spatially distributed network approach by COAT with large spatial and temporal coverage and co-353 location of measurements covering the terrestrial above-ground food web is another example. COAT measures vegetation 354 from 57 module stations covering large parts of Nordenskioldsland, Isfjorden and Brøggerhalvøya in central Svalbard. There 355 is a clear need across all the environments for special focus on the autumn and spring periods.

356 While the current focus on the major science hubs represents a disadvantage in terms of covering more different areas and 357 habitat types as detailed above, there is clear potential identified for co-location of all the different types of observations from 358 all parts of the ESS, this way developing real supersites. This should complement existing infrastructure, with a high level of 359 coordination, long-term planning, and funding. It would have the advantage of fewer sites to maintain, allowing for a more 360 sustainable observation system. It would also allow for focusing on much closer collaboration on new methods and 361 technologies across SIOS, with a potential for more efficient sharing of knowledge. Knowledge gained from the supersites 362 may be used to guide the selection of a subset of measurement types for observations with higher spatial and temporal coverage. 363 An ambitious tool identified is dedicated method-based action forces, that would make SIOS able to respond quickly to extreme 364 events such as solar storms, sudden stratospheric warmings (SSWs), glacial lake outburst floods (GLOFs) or various 365 meteorological extremes, such as rainstorms and avalanches, the latter of which are also highly relevant to be able to perform 366 a full-scale study of the water cycle changes and its consequences.

Likewise, the need for real-time access to SIOS observations are important, particularly for extreme events, for increasing the return of data from desirable but high-risk deployments (such as moorings or instruments near or on surging glaciers, or rocket launches into specific atmospheric phenomena), but also for more widespread use of the SIOS data.

#### 4.5. Discussion and conclusion

370

371 This synthesis of knowledge gaps based on the first four years of operation of the Svalbard Integrated Arctic Earth Observing 372 System (SIOS) builds on a unique and strong international collaboration. No other observing system exists which is this wide-373 ranging, covering all part of ESS within a specific regional area, yet at the same time supported so widely internationally and 374 so well-coordinated. When developing a full-scale Earth science observation system as SIOS, with the comprehensive full 375 scale ESS ambition that SIOS has, it is very natural for researchers within the individual disciplines and even subdisciplines 376 to first start working closer together before being able to focus more on the interdisciplinarity necessary for performing full-377 scale ESS analysing how the observed parameters influence each other. This is clearly the case for SIOS after the first four 378 years of operation.

379 Ways to accommodate this important next step include the implementation of above-mentioned workshops on interdisciplinary 380 topics as well as the development of supersites. Also, a workshop across all of SIOS working groups is planned to increase the 381 collaboration and interdisciplinarity of SIOS. Hopefully also scientific collaboration between two environments might start 382 being more developed in SIOS, such as already developed in the fully ecosystem-based observation system of COAT 383 combining climate and ecology, designed to observe, understand and predict outcomes from climate change (drivers) on tundra 384 ecosystems (Ims & Yoccos, 2017). In addition SIOS is operating training activities in the form of small courses on different 385 key SIOS observation techniques, SIOS data availability and SIOS remote sensing opportunities for all interested. Increased 386 interdisciplinarity can also be obtained by further developing the major science hubs in Svalbard into real supersites 387 complementing existing infrastructure allowing even closer collaboration on particular new technologies and methods 388 including real-time access to observations across SIOS. Just as obtaining better spatial and temporal observation coverage in 389 and around Svalbard, including the physiographically different regions of Svalbard, both the various land-, sea- and icescapes 390 and boundaries between them in the coastal zone, would lead to increased potential for interdisciplinarity.

391 Other ways forward will be to increase the use of the SIOS observations through the SIOS data catalogue for Earth System 392 modelling, to obtain improved process understanding that bridges science disciplines. This will demand working to expand 393 the SIOS community with modellers from different scientific fields, just as increased collaboration between modellers and the 394 observational groups in SIOS needs to be established to enable observing at the relevant scales and resolutions, and of missing 395 parameters. The Earth system modelling community could make little use of high resolution regional data in the early stages 396 of SIOS but presently as model resolution approaches sub-regional scales it becomes increasingly relevant to utilise models 397 for observation design as well as accrued data to calibrate and verify model output. The SIOS Observation Facility Catalogue 398 and the Research in Svalbard database are important tools for developing interdisciplinarity in Svalbard ESS. Just as the SESS 399 reports are also an integral part of the strategic development of the observing system, called the SIOS science wheel. This 400 bottom-up approach, which is complemented with rising societal needs and member priorities, leads to the outcomes from the 401 SIOS scienceScience wheelr (Fig. 3). In addition, the harmonised SIOS core data, new research infrastructure and research 402 projects are all innovations leading to increased interdisciplinarity, highly encouraged through the SIOS optimization and 403 access calls. Finally, SIOS offers innovation awards Innovation Awards to encourage further developing, also high risk – high 404 gain, technological and/or other ESS key activities that address knowledge gaps identified by the SIOS community.

Further, as Svalbard is experiencing the largest ongoing warming in the Arctic and worldwide, this puts SIOS in a unique position to perform a full-scale study of all processes impacting ESS dynamics controlling the water cycle using all parts of the SIOS observation network, with large potential for increasing the understanding of key mechanisms in the Earth System. The clear identification of a joint scientific focus, studying the water cycle changes and its consequences using all parts of the SIOS ESS observation network, will function well also as a focal point for cross-disciplinary work. Despite a disciplinary focus, snow, precipitation and hydrology have been identified as overlapping topics in many SESS contributions, but not prominent in the marine environment. These topics are therefore connected to all environments primarily on land, but observed 412 and treated in different ways within the different environments. This is important for the identified scientific focus on the 413 changing water cycle. Hence, SIOS has potential to develop a multidisciplinary study with data products and modelling 414 approaches based on the variety of observations that is being collected and supplement this with additional necessary new 415 observations leading to increased Earth System understanding of current and future dynamics.

416 There is also a need for increased regional collaboration using SIOS in scales broader than just Svalbard, when aiming for full 417 Earth System understanding within the Arctic. This means collaborating primarily with the rest of the Arctic. The international 418 'Sustaining Arctic Observing Networks' (SAON) is the regional facilitator aiming at coordinating, improving, integrating and 419 sustaining pan-Arctic observations during rapid environmental and social change, with a main focus on specifically addressing 420 key gaps in coordination (Starkweather et al., 2021). With SIOS in the warmest part of the Arctic, and the largest climatic 421 gradient in the high Arctic existing between Svalbard and cold North Greenland, closer collaboration with Greenland could be 422 a first natural step. In Greenland, the main aim of the 'Greenland Integrated Observing System' (GIOS), https://gios.org/) is 423 to resolve and understand the mechanisms behind climate and environmental change in Greenland and beyond. GIOS is 424 developing a network of sustainable long-term research infrastructures in and around Greenland observing the changing air, 425 ice, land, and ocean conditions. GIOS is, as opposed to SIOS, a national research infrastructure linking all institutions and 426 universities currently carrying out Arctic research in the Danish Realm. SIOS and GIOS have started discussing to increase 427 theincreasing collaboration within research, higher education and logistics. Interhemispheric co-operation is also another 428 obvious step with networks in the Antarctic Region such as SCAR (Scientific Committee on Antarctic Research) as an 429 obvious collaboration partner. Initiatives in specific disciplines, such as GRAPE (Global Navigation Satellite System Research 430 and Application for Polar Environment) are already in place. The research outlined through SIOS would benefit from being 431 part of global observing systems such as the SuperDARN (Super Dual Auroral Radar, Chisham et al. 2007) atmospheric 432 network. Such global networks, with commensurable data products, allow regional effects to be placed in a global context.

433 SIOS is making use of the Earth Observing System (EOS) program of NASA with its different satellite missions and scientific 434 instruments comprised of a series of coordinated polar-orbiting satellites designed to monitor and understand key components 435 of the climate system and their interactions through long-term global observations of the land surface, the biosphere, 436 atmosphere and oceans (Platnik, 2022). This also enables direct comparison between Svalbard and particularly the rest of the 437 Arctic, of the different ESS components which are being remotely observed. To make best use of this data, links between 438 existing EOS data needsneed to be established, and data need to be available in formats that global Earth system modelling 439 can make use of.

Finally, many of the observations collected by regional observation systems like SIOS have large potential to add to improved
understanding of how people living in the Arctic are affected by climatic changes in many different ways (e.g., by landslides,
avalanches, coastal erosion). Such understandingCOAT has a clear goal of providing management relevance. Clearly, also
SIOS can assist humans and societies to develop management of climate change impacts. Such assistance is needed for

- 444 developing resilience and adaptation to enable Arctic communities to deal with the consequences of the ongoing climatic
- 445 changes. Presently, with the move towards involving local communities directly in climate change observations and research,
- 446 this might place SIOS in a new role as also contributing more directly to societal needs.

## 447 Data Availability

- 448 Data for Figure 1 is available through the Norwegian Meteorological Institute online service. Data for Figure 2 is
- 449 available in the SIOS Observation facility catalogue.

# 450 Author contributions

451 All authors have contributed to the SIOS synthesis process, and all have contributed to writing this manuscript.

# 452 **Competing interests**

453 The authors declare that they have no conflict of interest.

# 454 Disclaimer

# 455 Acknowledgements

- 456 The authors would like to acknowledge the support from the Research Council of Norway through projects No. 291644,
- 457 No.322387 & No. 269927 and Norwegian Space Agency through contract No. NIT 12.20.5. We thank our SIOS colleagues
- 458 who have contributed with SESS reporting, and those who assisted us during the thematic workshops to start synthesising the
- 459 SESS recommendations. Thanks to Åshild Ø. Pedersen, Norwegian Polar Institute for comments improving the revised
- 460 <u>manuscript on terrestrial biology</u>. Finally, we very much appreciate the comments by two anonymous reviewers, which have
- 461 <u>largely improved the revised manuscript.</u>

# 462 **References**

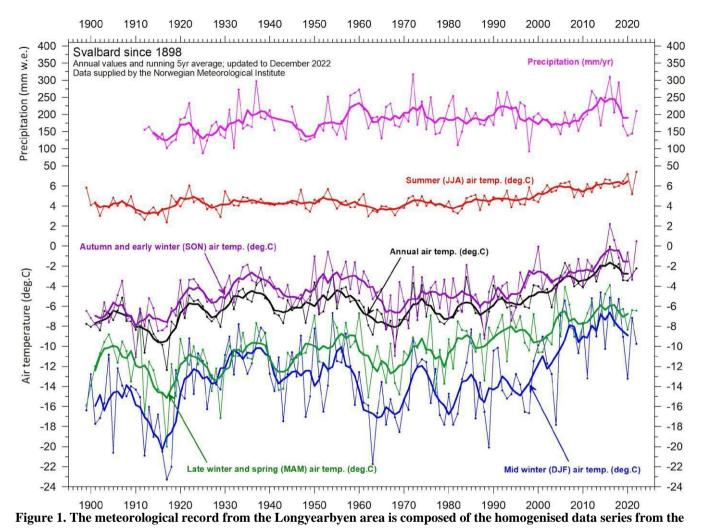
- Assmy, P, Kvernvik, A.C., Hop, H, Hoppe, C.J.M., Chierici, M., David, D.T., Duarte, P., Fransson, A., Martin Garcia, L., Kwasniewski, S.,
   Maturilli, M., Pavlova, O., Tatarek, A., Wiktor, J.M., Wold, A., Wolf, K.K.E., Bailey, A., 2023, Plankton dynamics in Kongsfjorden during
   two years of contrasting environmental conditions. *Progress in Oceanography*, https://doi.org/10.1016/j.pocean.2023.102996.
- Bintanja, R., Selten, F., (2014). Future increases in Arctic precipitation linked to local evaporation and sea-ice retreat. *Nature* 509, 479–482.
   https://doi.org/10.1038/nature13259
- Bischof, K., Convey, P., Duarte, P., Gattuso, J.-P., Granberg, M., Hop, H., Hoppe, C., Jiménez, C., Lisitsyn, L., Martinez, B., Roleda, M.Y.,
   Thor, P., Wiktor, J.M., Gabrielsen, G.W., 2019. Kongsfjorden as Harbinger of the Future Arctic: Knowns, Unknowns and Research
   Priorities, in: Hop, H., Wiencke, C. (Eds.), *The Ecosystem of Kongsfjorden, Svalbard. Springer International Publishing*, Cham, pp. 537–
   562. https://doi.org/10.1007/978-3-319-46425-1\_14
- <u>Bjorkman, A.D., García Criado, M., Myers-Smith, I.H. et al., 2020. Status and trends in Arctic vegetation: Evidence from experimental</u>
   <u>warming and long-term monitoring. *Ambio* 49, 678–692.</u>

- Chisham G, Lester M, Milan SE, Freeman MP, Bristow WA, Grocott A, McWilliams KA, Ruohoniemi JM, Yeoman TK, Dyson PL,
   Greenwald RA, 2007. A decade of the Super Dual Auroral Radar Network (SuperDARN): Scientific achievements, new techniques and
   future directions. *Surveys in Geophysics* 28(1):33–109 437
- 477 <u>Cnossen, I., 2020. Analysis and attribution of climate change in the upper atmosphere from 1950 to 2015 simulated by WACCM-X.</u>
   478 Journal of Geophysical Research: *Space Physics*, 125, e2020JA028623, https://doi.org/10.1029/2020JA028623
- 479 <u>Constable, A.J., S. Harper, J. Dawson, K. Holsman, T. Mustonen, D. Piepenburg, and B. Rost, 2022. Cross-Chapter Paper 6: Polar</u>
   480 <u>Regions. In: Climate Change 2022: Impacts, Adaptation and Vulnerability. Contribution of Working Group II to the Sixth Assessment</u>
   481 <u>Report of the Intergovernmental Panel on Climate Change [H.-O. Pörtner, D.C. Roberts, M. Tignor, E.S. Poloczanska, K. Mintenbeck, A.</u>
   482 <u>Alegría, M. Craig, S. Langsdorf, S. Löschke, V. Möller, A. Okem, B. Rama (eds.)]. Cambridge University Press, Cambridge, UK and New</u>
- 483 York, NY, USA, pp. 2319–2368, https://doi:10.1017/9781009325844.023
- 484 <u>Descamps, S., Aars, J., Fuglei, E., Kovacs, K.M., Lydersen, C., Pavlova, O., Pedersen, Å.Ø., Ravolainen, V. and Strøm, H., 2017. Climate
   485 <u>change impacts on wildlife in a High Arctic archipelago Svalbard, Norway. *Glob Change Biol*, 23: 490-502.
   486 https://doi.org/10.1111/gcb.13381
  </u></u>
- <u>Efstathiou, E., Eldevik, T., Arthun, M. & Lind, S., 2022. Spatial patterns, mechanisms and predictability of Barents Sea ice change. J.</u>
   <u>*Clim.* 35(10), 2961–2973. https://doi.org/10.1175/JCLI-D-21-0044.1</u>
- Feldner J., Hübner C., Lihavainen H., Neuber R., Zaborska A. (eds), 2022. SESS report 2021, Svalbard Integrated Arctic Earth Observing
   System, Longyearbyen. https://sios-svalbard.org/SESS\_Issue4.
- Hall, C.M., Tsutsumi, M., 2020. Neutral temperatures at 90 km altitude over Svalbard (78°N 16°E), 2002–2019, derived from meteor radar
   observations, *Polar Science*, Volume 24, 100530, ISSN 1873-9652, https://doi.org/10.1016/j.polar.2020.100530.
- Hansen B.B., Isaksen K., Benestad R.E. et al., 2014. Warmer and wetter winters: characteristics and implications of an extreme weather
   event in the High Arctic. *Environmental Research Letter*, 9, 114021
- Holmen, S.E., Dyrland, M.E. & Sigernes, F., 2014. Mesospheric temperatures derived from three decades of hydroxyl airglow
   measurements from Longyearbyen, Svalbard (78°N). *Acta Geophys.* 62, 302–315. https://doi.org/10.2478/s11600-013-0159-4
- Ims, R.A., Jepsen, J.U., Stien, A. & Yoccoz, N.G., 2013. Science plan for COAT: Climate-ecological Observatory for Arctic Tundra.
   *Fram Centre Report Series* 1, Fram Centre, Norway, 177 pages.
- Ims, R.A. & Yoccoz, N.G., 2017. Ecosystem-based monitoring in the age of rapid climate change and new technologies, Current Opinion
   in *Environmental Sustainability*, 29, 170-176, https://doi.org/10.1016/j.cosust.2018.01.003.
- 501 IPCC Climate Change 2021: The Physical Science Basis. Working Group I Contribution to the IPCC Sixth Assessment Report.
- Isaksen, K., Nordli, Ø., Ivanov, B., Køltzow, M.A.Ø., Aaboe, S., Gjelten, H.M., Mezghani, A., Eastwood, S., Førland, E., Benestad, R.E.,
   Hanssen-Bauer, I., Brækkan, R., Sviashchennikov, P., Demin, V., Revina, A., Karandasheva, T., 2022. Exceptional warming over the
   Barents area. *Scientific Reports* 12:9371. https://doi.org/10.1038/s41598-022-13568-5
- Lastovicka, J., Urbar, J., Kozubek, M., 2017. Long-term trends in the total electron content. *Geophys. Res. Lett.*, 44, 8168–8172, https://doi:10.1002/2017GL075063
- Maliniemi, V, Marsh, R Daniel, Tyssøy, H.N, Smith-Johnsen, C, 2020. Will climate change impact polar nox produced by energetic
   particle precipitation?, *Geophysical Research Letters* 47(9), 2020–087041
- 509 Meredith, M., M. Sommerkorn, S. Cassotta, C. Derksen, A. Ekaykin, A. Hollowed, G. Kofinas, A. Mackintosh, J. Melbourne-Thomas,
- 510 M.M.C. Muelbert, G. Ottersen, H. Pritchard, and E.A.G. Schuur, 2019: Polar Regions. In: IPCC Special Report on the Ocean and
- 511 Cryosphere in a Changing Climate [H.-O. Pörtner, D.C. Roberts, V. Masson-Delmotte, P. Zhai, M. Tignor, E. Poloczanska, K.
- 512 Mintenbeck, A. Alegría, M. Nicolai, A. Okem, J. . Petzold, B. Rama, N.M. Weyer (eds.)].

- Moreno-Ibáñez M., Hagen J.O., Hübner C., Lihavainen H., Zaborska A. (eds), 2021. SESS report 2020, Svalbard Integrated Arctic Earth
   Observing System, Longyearbyen. https://sios-svalbard.org/SESS\_Issue3.
- Müller, M. et al., 2022. Decline of sea-ice in the Greenland Sea intensifies extreme precipitation over Svalbard. *Weather and Climate Extremes*, 36, 100437, https://doi.org/10.1016/j.wace.2022.100437.
- 517 Nordli, O. et al., 2020. Revisiting the extended Svalbard Airport monthly temperature series, and the compiled corresponding daily series
   518 <u>1898–2018. Polar Res. https://doi.org/10.33265/polar.v39.3614</u>
- 519 Norges forskningsråd, 1997. Organisering av forskningen på Svalbard, Norwegian Research Council report, ISBN 82-12-00864-9.
- <u>Oliver, W. L., S.-R. Zhang, and L. P. Goncharenko, 2013. Is thermospheric global cooling caused by gravity waves?, J. Geophys. Res.</u>
   <u>Space Physics, 118, 3898–3908, https://doi:10.1002/jgra.50370</u>
- <u>O'Connell, M.J., Huiskes A.H.L., Loonen M.J.J.E., Madsen J., Klaassen M. & M. Rounsevell, 2006. Developing an integrated approach to understanding the effects of climate change and other environmental alterations at a flyway level. Waterbirds around the world. Eds. G.C.
   <u>Boere, C.A. Galbraith & D.A. Stroud. pp. 385-397.</u>
  </u>
- 525 Orr, E., Hansen, G., Lappalainen H., Hübner C., Lihavainen, H. (eds) 2019: SESS report 2018, Svalbard Integrated Arctic Earth Observing
   526 System, Longyearbyen. https://sios-svalbard.org/SESS\_Issue1
- Pedersen, Å. Ø., Stien, J., Albon, S., Fuglei, E., Isaksen, K., Liston, G. & Ims, R. A., 2020. Climate-ecological observatory for Arctic
   Tundra (COAT). State of Environmental Science in Svalbard (SESS) Report 2019, 58-83.
- 529 Pedersen, Å. Ø., Convey, P., Newsham, K. K., Mosbacher, J. B., Fuglei, E., Ravolainen, V., Hansen, B. B., Jensen, T. C., Augusti, A.,
- Biersma, E. M., Cooper, E. J., Coulson, S. J., Gabrielsen, G. W., Gallet, J. C., Karsten, U., Kristiansen, S. M., Svenning, M. M., Tveit, A.
   T., Uchida, M., ... Loonen, M. J. J. E., 2022. Five decades of terrestrial and freshwater research at Ny-Ålesund, Svalbard. *Polar Research*, 41, [6310]. https://doi.org/10.33265/polar.v41.6310
- Peeters, B. et al., 2019. Spatiotemporal patterns of rain-on-snow and basal ice in high Arctic Svalbard: detection of a climate-cryopshere
   regime shift. *Environmental Research Letters*, 14, 015002. https://doi.org/10.1088/1748-9326/aaefb3
- 535 Platnik, S., 2022. "Earth Observing System". NASA's Earth Observing System.
- Serreze, et al., 2015. Extreme daily precipitation events at Spitsbergen, an Arctic Island. *International Journal of Climatology*, 35, 4574 4588. https://doi.org/10.1002/joc.4308
- 538 <u>St.meld.nr.22, 2009, Stortingsmelding nr. 22 (2008-2009) Svalbard, Det Kongelige Justis- og Politidepartement, Norwegian Parliament</u>
   539 <u>White paper, in Norwegian.</u>
- Starkweather, S., Larsen, J.R., Kruemmel, E., Eicken, H., Arthurs, D., Bradley, A.C., Carlo, N., Christensen, T., Daniel, R., Danielsen, F.,
   Kalhok, S., Karcher, M., Johansson, M., Jóhannsson, H., Kodama, Y., Lund, S., Murray, M.S., Petäjä, T., Pulsifer, P.L., Sandven, S.,
   Sankar, R.D., Strahlendorff, M., & Wilkinson, J., 2021. Sustaining Arctic Observing Networks' (SAON) Roadmap for Arctic Observing
   and Data Systems (ROADS). Arctic, 74, SUPPL. 1 (2021) P. 56 68, https://doi.org/10.14430/arctic74330
- Stober, G., Kuchar, A., Pokhotelov, D., Liu, H., Liu, H.-L., Schmidt, H., Jacobi, C., Baumgarten, K., Brown, P., Janches, D., Murphy, D.,
   Kozlovsky, A., Lester, M., Belova, E., Kero, J., and Mitchell, N., 2021. Interhemispheric differences of mesosphere–lower thermosphere
   winds and tides investigated from three whole-atmosphere models and meteor radar observations, *Atmos. Chem. Phys.*, 21, 13855–13902,
   https://doi.org/10.5194/acp-21-13855-2021
- 548 <u>Van den Heuvel F., Hübner C., Błaszczyk M., Heimann M., Lihavainen H. (eds) 2020: SESS report 2019</u>, Svalbard Integrated Arctic Earth
   549 <u>Observing System, Longyearbyen. https://sios-svalbard.org/SESS\_Issue2</u>

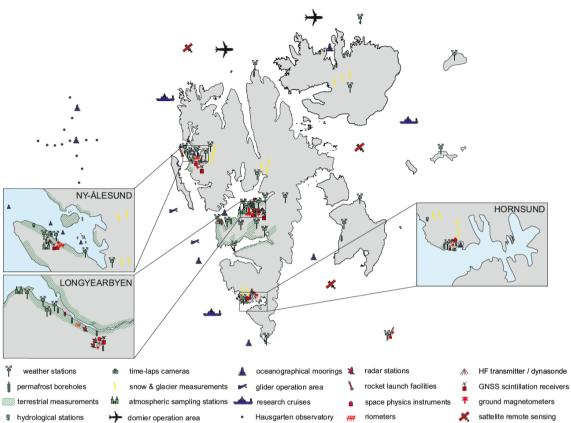
- Wurst, Sabine, M. Bittner, P. J. Espy, W. John R. French, and F. J. Mulligan, (2023) Hydroxyl airglow observations for investigating atmospheric dynamics: results and challenges, *Atmos. Chem. Phys.*, 23, pp. 1599–1618, https://doi.org/10.5194/acp-23-1599-2023
- Zdanowicz C., Gallet J.-C., Salvatori R., Malnes E., Isaksen K., Hübner C., Jones E., & Lihavainen H., 2023. An agenda for the future of
   Arctic snow research: the view from Svalbard. *Polar Research*, 42. https://doi.org/10.33265/polar.v42.8827\_

 Zhang, Shun-Rong, et al., 2016. "Ionospheric ion temperature climate and upper atmospheric long-term cooling." *Journal of Geophysical Research: Space Physics* 121.9 (2016): 8951-8968. https://doi.org/10.1002/2016JA022971 **4.3.** Figures



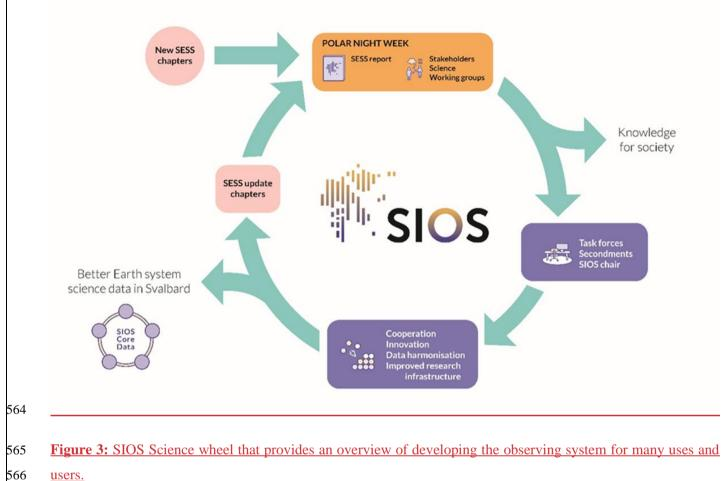
558 Norwegian Meteorological Institute (1898-2022).





- 561 Figure 2. SIOS observation infrastructure in Svalbard, with the three main science hubs Longyearbyen, Hornsund and
- 562 Ny-Ålesund inset to present all the various types of observations in more detail.

# AN OBSERVING SYSTEM FOR MANY



# 4. Tables

Atmosphere	Cryosphere	Marine	Terrestrial
Support continued funding of large scale, multi-disciplinary infrastructure, such as the Svalbard SuperDARN radar	Science based coordination of the cryospheric observations	Development of the marine environmental observing infrastructure - autonomous observational sites	Focus on co-location of basic cryospheric observations and subsequent long-term studies on biota at similar spatial and temporal scales
Provision of data management and online open access portal to facilitate easier sharing of datasets	Integrated SIOS observations supersites	Provision of new datasets by e.g., enhancing measurement capabilities	Focus on new methods and technologies using automated sensors, animal trackers and cameras
Better harmonisation of the geographical and temporal coverage of atmospheric observations and applying standardized observation methods	Common cryospheric methodologic al infrastructure priorities	Harmonised methodologies for in situ observations and data harmonisation	Develop model-based quantitative analyses of ecosystem processes using SIOS datasets
Enhance the spatial scale of the atmospheric observational network	Establish SIOS action force for extreme events	Support for research exploring linkages between fjord, shelf and open ocean systems	Develop interphases between monitoring-based ecosystem science and end-users

Table 1. Key synthesised recommendations identified with the four environments of SIOS.

- 570 <u>5. Supplementary information</u>
- 571 <u>S1. Table of names, acronyms, countries and homepages of the 28 SIOS institutions</u>

Institution full name	<u>Acronym</u>	<b>Country</b>	<u>Website</u>
Alfred Wegener Institute, Helmholtz	AWI	Germany	https://www.awi.de/
centre for polar and marine research			
Andoya	<u>ASP</u>	<u>Norway</u>	https://www.andoyaspace.no/
Geological Survey of Norway	<u>NGU</u>	<u>Norway</u>	http://www.ngu.no/en/
Institute for Atmospheric and Earth System Research of the University of Helsinki	INAR	<u>Finland</u>	https://www.helsinki.fi/en/ina r-institute-for-atmospheric- and-earth-system-research
Institute of Geophysics, Polish Academy of Sciences	IG PAS	Poland	<u>http://www.igf.edu.pl/home.p</u> <u>hp</u>
Institute of Marine Research	IMR	<u>Norway</u>	http://www.imr.no/en
Korea Polar Research Institute	KOPRI	Rep. of Korea	https://eng.kopri.re.kr/
NILU	<u>NILU</u>	<u>Norway</u>	https://www.nilu.no/
Norwegian Research Centre AS	NORCE	<u>Norway</u>	https://www.norceresearch.n o/en/
NORSAR	NORSAR	<u>Norway</u>	https://www.norsar.no/home/
Norwegian University of Science and Technology	<u>NTNU</u>	<u>Norway</u>	https://www.ntnu.edu/
Nansen Environmental and Remote Sensing Center	NERSC	<u>Norway</u>	https://www.nersc.no/
National Centre for Polar and Ocean Research	NCPOR	<u>India</u>	http://www.ncaor.gov.in/
National Institute for Polar Research	<u>NIPR</u>	<u>Japan</u>	http://www.nipr.ac.jp/english
National Research Council of Italy	<u>CNR</u>	<u>Italy</u>	https://www.cnr.it/en
Norwegian Institute for Nature Research	<u>NINA</u>	<u>Norway</u>	https://www.nina.no/
Norwegian Institute for Water Research	<u>NIVA</u>	<u>Norway</u>	https://www.niva.no/en
Norwegian Meteorological Institute	<u>MET</u> <u>Norway</u>	<u>Norway</u>	https://www.met.no/en
Norwegian Polar Institute	<u>NPI</u>	<u>Norway</u>	http://www.npolar.no/en/
Norwegian Water Resources and Energy Directorate	<u>NVE</u>	<u>Norway</u>	https://www.nve.no/english/
Swedish Polar Research Secretariat	<u>SPRS</u>	<u>Sweden</u>	https://polar.se/en/
The Norwegian Geotechnical Institute	<u>NGI</u>	<u>Norway</u>	https://www.ngi.no/
The University Centre in Svalbard	<u>UNIS</u>	<u>Norway</u>	https://www.unis.no/
The Arctic University of Norway	<u>UiT</u>	<u>Norway</u>	https://en.uit.no/
University of Bergen	<u>UiB</u>	<u>Norway</u>	http://www.uib.no/en
University of Groningen	<u>UG</u>	<u>Netherlands</u>	https://www.rug.nl/
University of Oslo	<u>UiO</u>	<u>Norway</u>	http://www.uio.no/english/
University of Silesia, Poland	<u>US</u>	<u>Poland</u>	http://english.us.edu.pl/